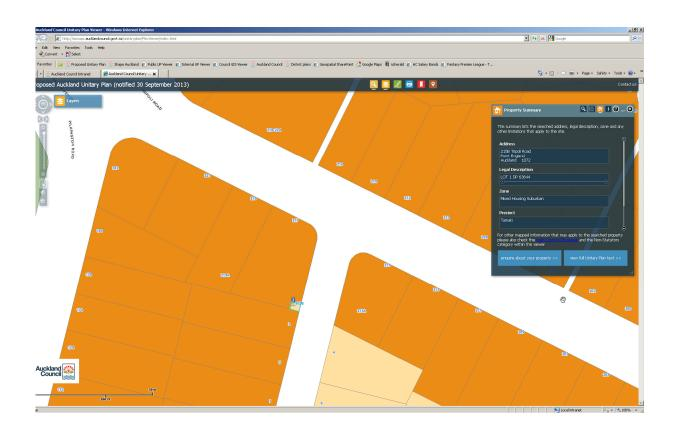
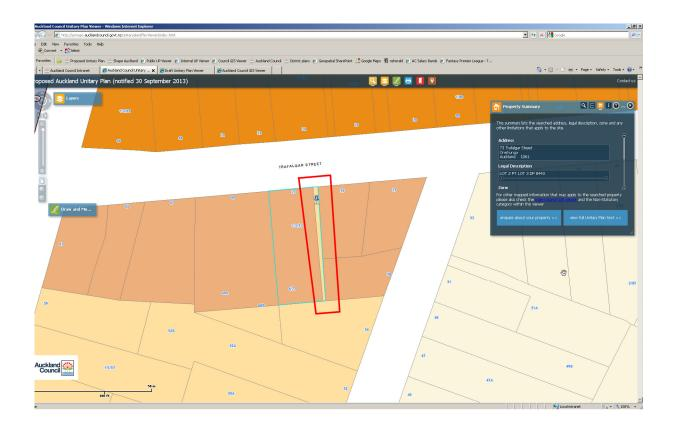


Rule or Section of Unitary Plan	MAPS - ZONE
Subject Site (if applicable)	215B Tripoli Road, Point England
Legal Description (if applicable)	Lot 1 DP 63644
Nature of change	Change zoning from 'Mixed Housing Suburban' to 'Terraced Housing and Apartment Buildings'
Effect of change	
Changes required to be made	Rezone parcel to Terraced Housing and Apartment Buildings



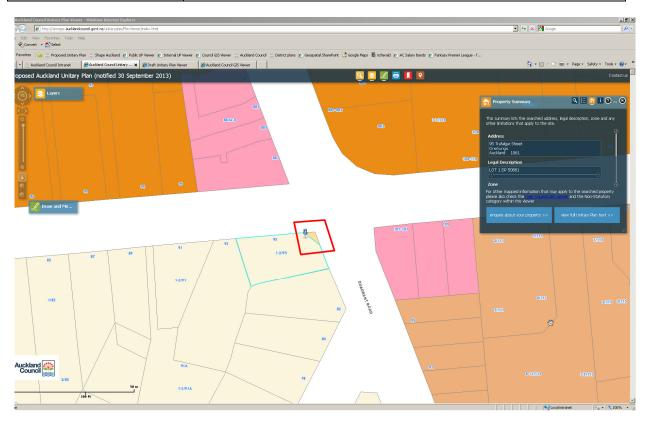


Rule or Section of Unitary Plan	MAPS - ZONE
Subject Site (if applicable)	73 Trafalgar Street, Onehunga
Legal Description (if applicable)	Pt Lot 3 DP 8443
Nature of change	Change zoning from 'Mixed Housing Urban' to 'Mixed Housing Suburban'
Effect of change	
Changes required to be made	Rezone Mixed Housing Urban

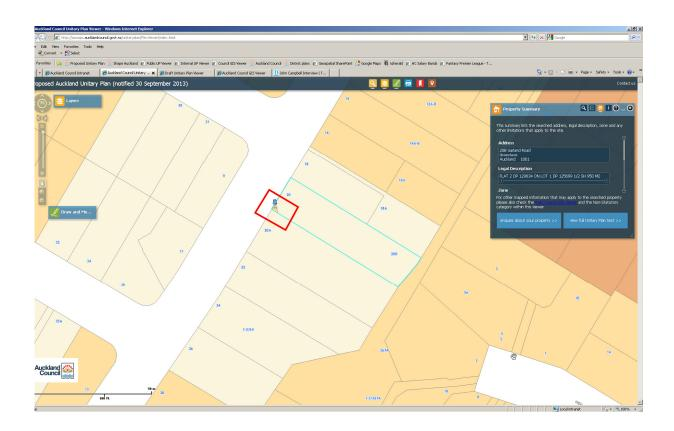




Rule or Section of Unitary Plan	MAPS - ZONE
Subject Site (if applicable)	95 Trafalgar Street, Onehunga
Legal Description (if applicable)	Lot 5 DP 50881
Nature of change	Change zoning from 'Mixed Housing Urban' to road
Effect of change	
Changes required to be made	Rezone to road

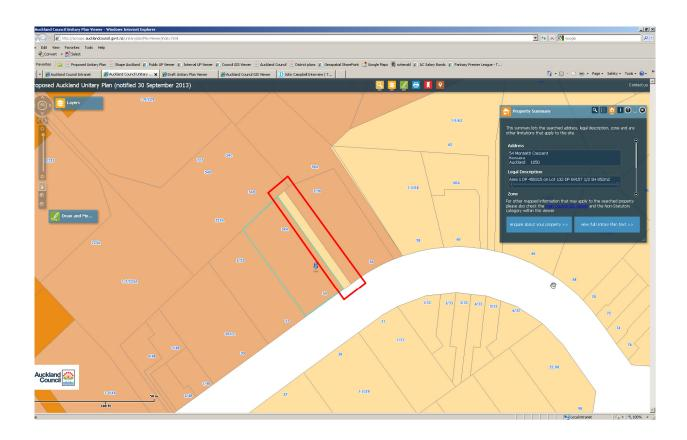








Rule or Section of Unitary Plan	MAPS - ZONE
Subject Site (if applicable)	54 Monteith Crescent, Remuera
Legal Description (if applicable)	Lot 10 DP 83492
Nature of change	Change zoning from 'Mixed Housing Suburban' to Mixed Housing Urban'
Changes required to be made	Rezone driveway as Mixed Housing Urban





Rule or Section of Unitary Plan	MAPS - ZONE
Subject Site (if applicable)	Near 104B Balmoral Road
Legal Description (if applicable)	Pt Lot 2 DP 8789
Nature of change	Currently walkway has been zoned as 'Mixed Housing Suburban' by mistake.
Changes required to be made	Rezone the parcel to 'Single House'





Rule or Section of Unitary Plan	MAPS - ZONE
Subject Site (if applicable)	Drive way near 23 Bolton Street
Legal Description (if applicable)	Lot 3 DP 197372
Nature of change	Driveway has been zoned as 'Mixed Housing Suburban' by mistake.
Effect of change	
Changes required to be made	Rezone the parcel to 'Single House'.



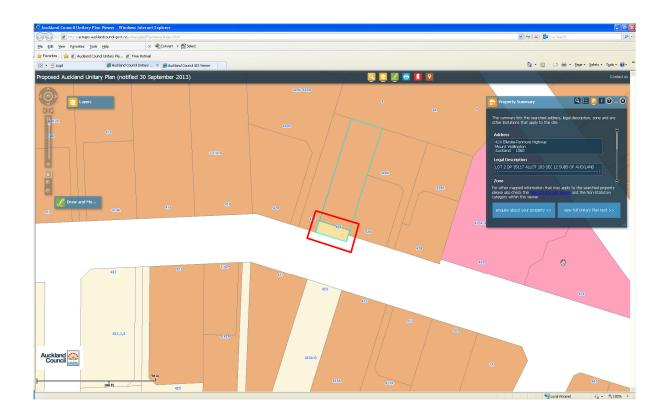


Rule or Section of Unitary Plan	MAPS - ZONE
Subject Site (if	140V, 146A, 150 Wellington Street
applicable)	116 Nelson Street
Legal Description (if	Pt Lot 1 DP 38411
applicable)	Pt Lot 3 DP 38411
	Lot 1 DP 53601
	Lot 6 DP427041
	Lot 2 DP319881
Nature of change	Driveway has been zoned as 'Mixed Housing Urban'
	by mistake.
Changes required to be	Rezone the parcel to 'Single House'.
made	



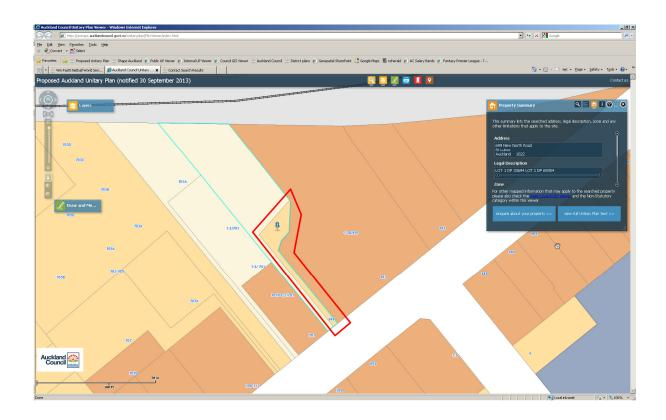


Rule or Section of Unitary Plan	MAPS - ZONE
Subject Site (if applicable)	424 Ellerslie-Panmure Highway, Mount Wellington
Legal Description (if applicable)	Allotment 183 SECT 12 SBRS OF Auckland
Nature of change	Change zoning from 'Mixed House Suburban' to 'Mixed House Urban'
Changes required to be made	Rezone parcel to 'Mixed Housing Urban'

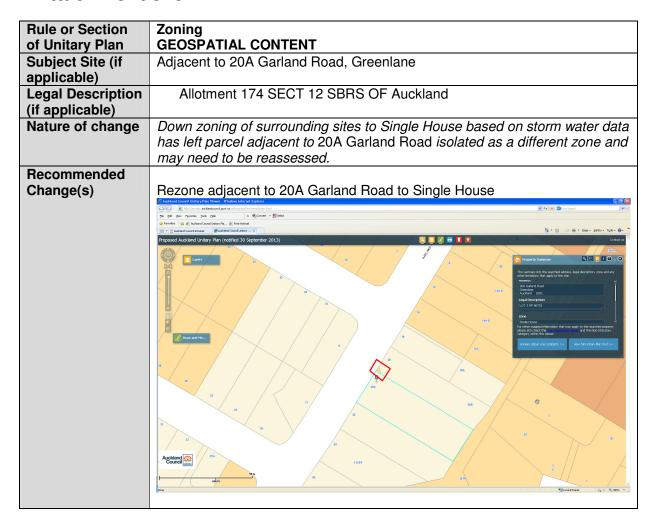




Rule or Section of Unitary Plan	MAPS - ZONE
Subject Site (if applicable)	699 New North Road, St Lukes
Legal Description (if applicable)	Lot 1 DP 69354
Nature of change	Zoning for this driveway should be 'Single House'. It is currently zoned as 'Mixed Housing Suburban'
Changes required to be made	Change zoning of the this parcel (driveway) to 'Single House'

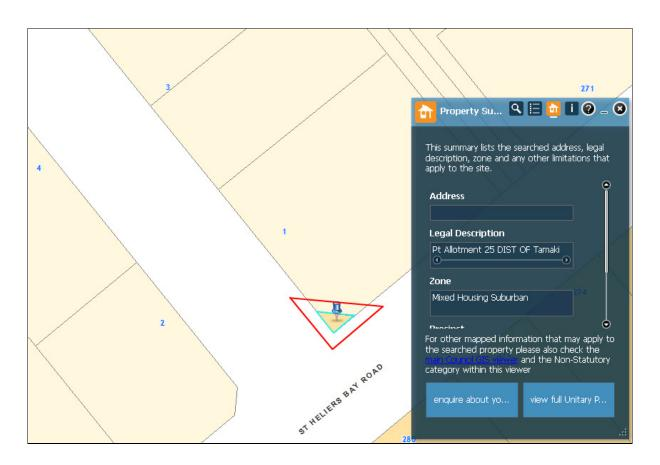






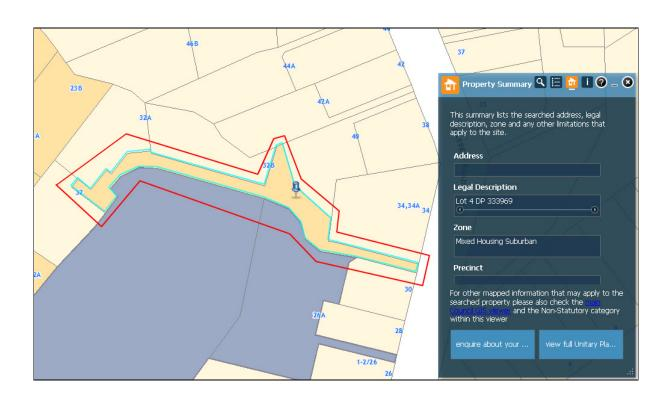


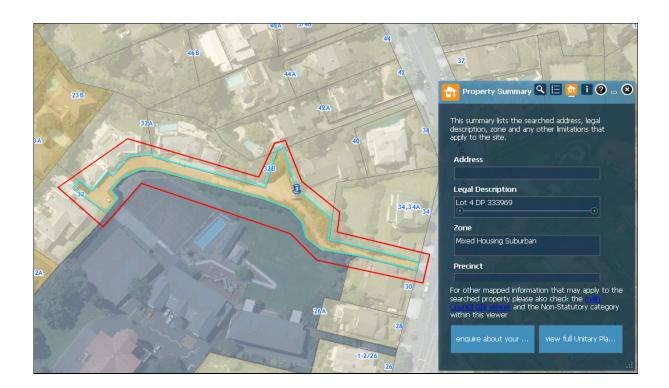
Rule or Section of Unitary Plan	MAPS - ZONE
Subject Site (if applicable)	1 Lammermoor Drive, St Heliers
Legal Description (if applicable)	Pt Allotment 25 DIST OF Tamaki
Nature of change	A small part of this property is zoned as 'Mixed Housing Suburban'. It needs to be zoned as 'Road' as it is not part of 1 Lammermoor Drive.
Changes required to be made	Zoning for the small parcel needs to be 'Road'.





Rule or Section of Unitary Plan	MAPS - ZONE
Subject Site (if applicable)	Near 30 Bassett Road, Remuera
Legal Description (if applicable)	Lot 4 DP 333969
Nature of change	This driveway is currently zoned as 'Mixed Housing Suburban'. It needs to be zoned as 'Single House'.
Changes required to be made	Zoning for the driveway needs to be 'Single House'

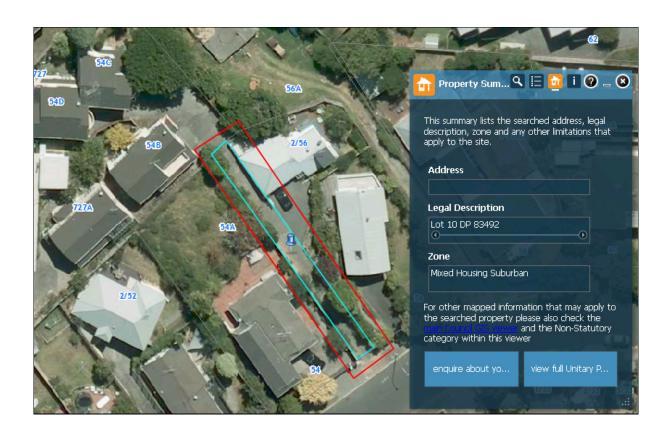






Rule or Section of Unitary Plan	MAPS - ZONE
Subject Site (if applicable)	54B Monteith Crescent, Remuera
Legal Description (if applicable)	Lot 10 DP 83492
Nature of change	This driveway for this property needs to be rezoned as 'Mixed Housing Urban'.
Changes required to be made	Zoning for the driveway needs to be 'Mixed Housing Urban'.







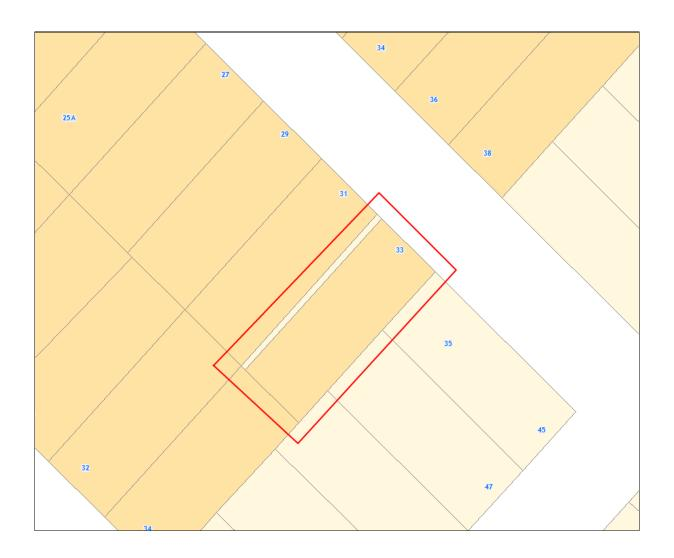
Rule or Section of Unitary Plan	Zoning GEOSPATIAL CONTENT
Subject Site (if applicable)	40, 42-44 & 46-48 Cornwall Park
Legal Description (if applicable)	Allotment 50 SECT 11 SBRS OF Auckland Allotment 49 SECT 11 SBRS OF Auckland Allotment 48 SECT 11 SBRS OF Auckland
Nature of change	These 3 small parcels are zoned as 'Mixed Housing Suburban'. The correct zoning seems to be 'Mixed Housing Urban'.
Recommended Change(s)	Change zoning of the 3 parcels to 'Mixed Housing Urban'





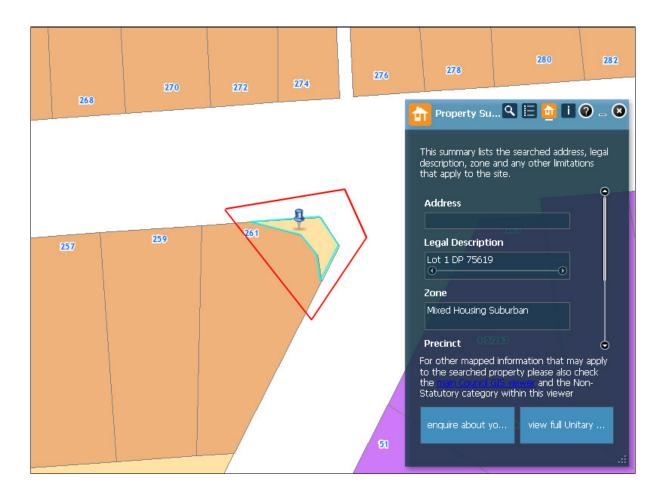


Rule or Section of Unitary Plan	MAPS - ZONE
Subject Site (if applicable)	33 Ennismore Road, Mount Albert
Legal Description (if applicable)	Pt Lot 11 DP 19853
Nature of change	The narrow parcel is incorrectly zoned as 'Single House'. The correct zoning is 'Mixed Housing Suburban'
Effect of change	
Changes required to be made	Change zoning of this parcel to 'Mixed Housing Suburban'



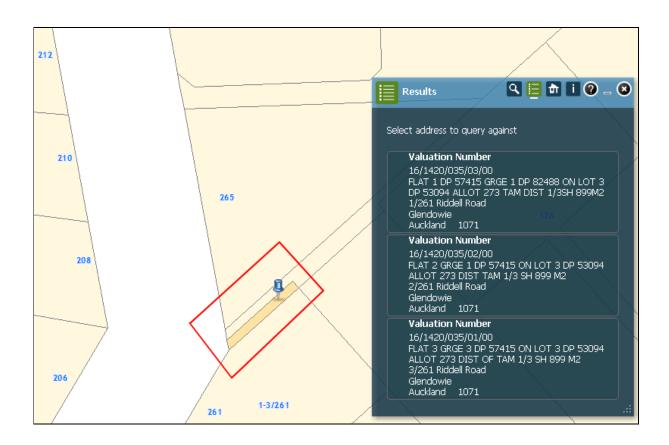


Rule or Section of Unitary Plan	MAPS - ZONE
Subject Site (if applicable)	261 Mount Smart Road, Onehunga
Legal Description (if applicable)	Lot 1 DP 75619
Nature of change	This parcel is incorrectly zoned as 'Mixed Housing Suburban'. The correct zoning for this would be 'Road'
Changes required to be made	Change zoning of this parcel to 'Road'



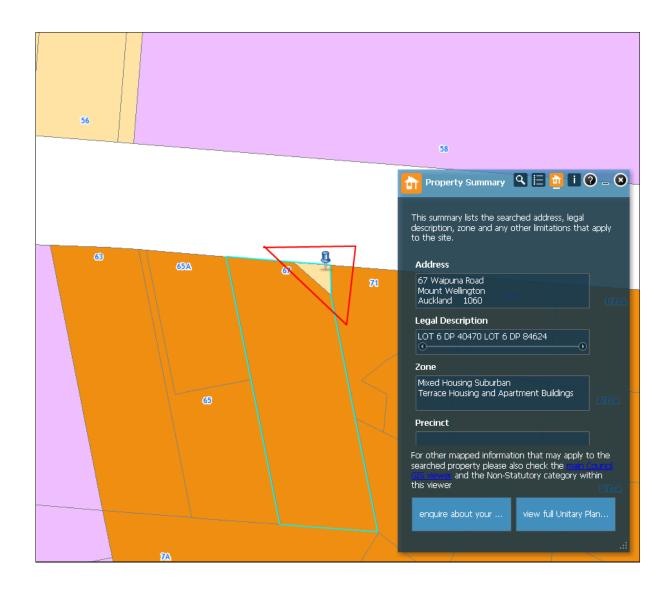


Rule or Section of Unitary Plan	MAPS - ZONE
Subject Site (if applicable)	261 Riddell Road, Glendowie
Legal Description (if applicable)	Allotment 273 DIST OF Tamaki
Nature of change	This small currently zoned as 'Mixed Housing Suburban' needs to be zoned as 'Single House'
Effect of change	
Changes required to be made	Change zoning of the small parcel to 'Single House'



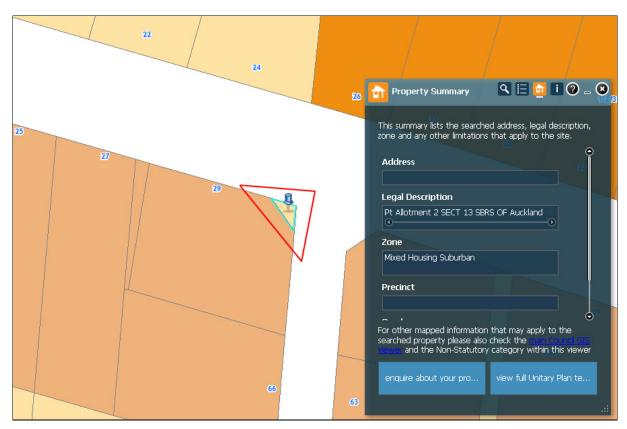


Rule or Section of Unitary Plan	MAPS - ZONE
Subject Site (if applicable)	67 Waipuna Road, Mount Wellington
Legal Description (if applicable)	Lot 6 DP 84624
Nature of change	The small corner parcel that is currently zoned as 'Mixed Housing Suburban' needs to be zoned as 'Terrace Housing and Apartment Buildings'
Changes required to be made	Change zoning of the small parcel to 'Terrace Housing and Apartment Buildings'





Rule or Section of Unitary Plan	MAPS - ZONE
Subject Site (if applicable)	29 Trafalgar Street, Onehunga
Legal Description (if applicable)	Pt Allotment 2 SECT 13 SBRS OF Auckland
Nature of change	The corner parcel needs to be rezoned as 'Road'
Effect of change	
Changes required to be made	Rezone the small parcel to 'Road'



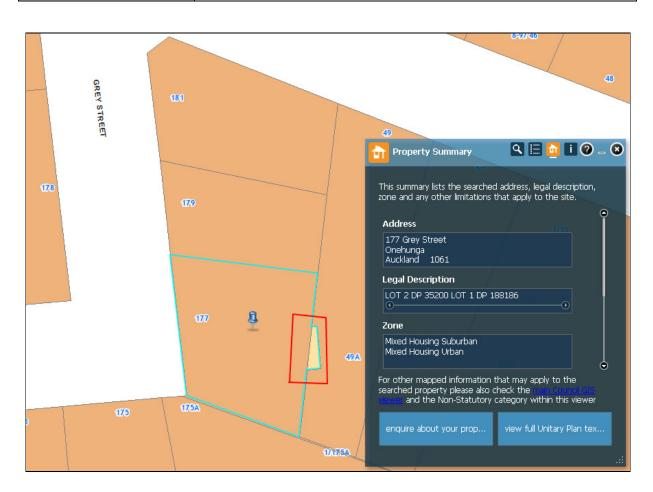


Rule or Section of Unitary Plan	MAPS - ZONE
Subject Site (if applicable)	22 St Lukes Road, St Lukes
Legal Description (if applicable)	
Nature of change	This parcel has been zoned as 'Mixed Housing Suburban' by mistake.
Effect of change	
Changes required to be made	Change zoning of this parcel from 'Mixed Housing Suburban' to 'Mixed Housing Urban.



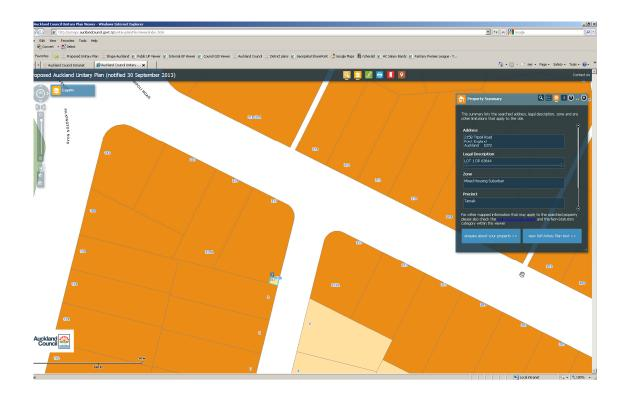


Rule or Section of Unitary Plan	MAPS - ZONE
Subject Site (if applicable)	177 Grey Street, Onehunga
Legal Description (if applicable)	Lot 1 DP 188186
Nature of change	A small part of this property is incorrectly zoned as 'Mixed Housing Suburban'. It needs to be changed to 'Mixed Housing Urban'
Changes required to be made	Change zoning of the small parcel to 'Mixed Housing Urban'





Rule or Section of Unitary Plan	MAPS - ZONE
Subject Site (if applicable)	215B Tripoli Road, Point England
Legal Description (if applicable)	Lot 1 DP 63644
Nature of change	Change zoning from 'Mixed Housing Suburban' to 'Terraced Housing and Apartment Buildings'
Effect of change	
Changes required to be made	Rezone parcel to Terraced Housing and Apartment Buildings





Rule or Section of Unitary Plan	MAPS - ZONE
Subject Site (if applicable)	Near 62 Hill Street Onehunga
Legal Description (if applicable)	Pt Lot 9 DEEDS O 17
Nature of change	This small parcel has been incorrectly zoned as 'Mixed Housing Suburban' and needs to be changed to 'Single House'
Changes required to be made	Change Zoning of the small parcel to 'Single House'.



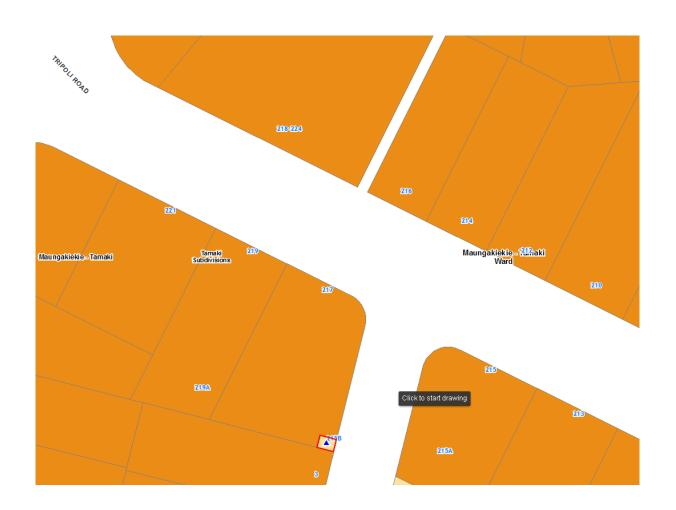


Rule or Section of Unitary Plan	MAPS - ZONE
Subject Site (if applicable)	47A Farrelly Avenue Mount Roskill
Legal Description (if applicable)	Lot 332B DP 50558 10m2
Nature of change	Part of this parcel has been zoned as 'Mixed Housing Suburban' by mistake.
Effect of change	
Changes required to be made	Change zoning of this parcel from 'Mixed Housing Suburban' to 'Mixed Housing Urban'.



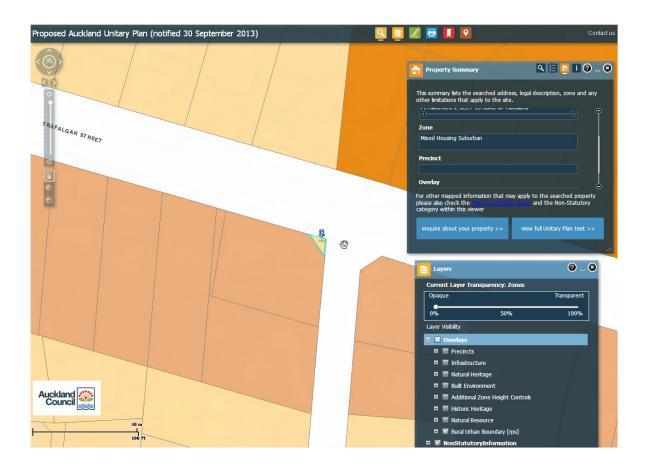


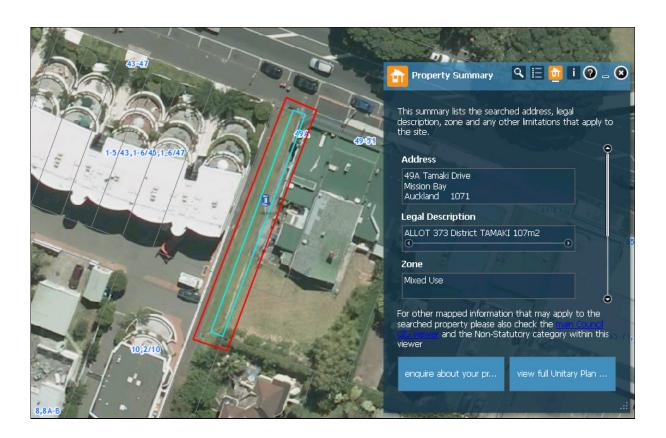
Rule or Section of Unitary Plan	MAPS - ZONE
Subject Site (if	215B Tripoli Road
applicable)	Point England Auckland 1072
Legal Description (if applicable)	LOT 1 DP 63644
Nature of change	Part of this parcel has been zoned as 'Mixed Housing Suburban' by mistake.
Effect of change	
Changes required to be made	Change zoning of this parcel from 'Mixed Housing Suburban' to 'Terrace Housing and Apartment Buildings'.





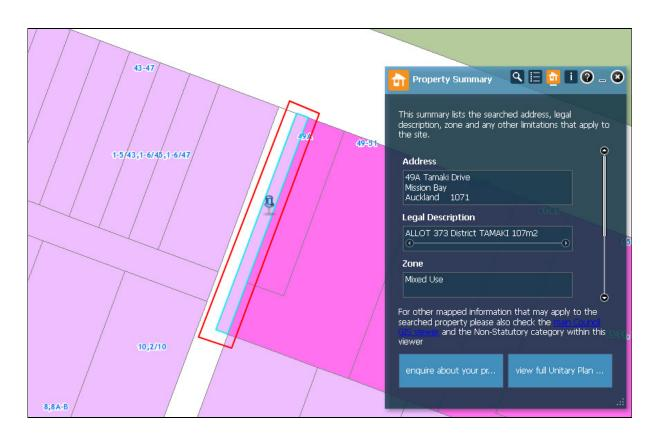
Rule or Section of Unitary Plan	MAPS - ZONE
Subject Site (if applicable)	Near 29 Trafalgar Street, Onehungar
Legal Description (if applicable)	Pt Allotment 2 SECT 13 SBRS OF Auckland
Nature of change	This parcel is incorrectly zoned as 'Mixed Use'. Its correct zoning is 'Road'
Effect of change	This part of parcel has been zoned as 'Mixed Housing Suburban' by mistake.
Changes required to be made	Change zoning of this parcel from 'Mixed Housing Suburban' to 'Mixed Housing Urban' as shown in Attachment 591.

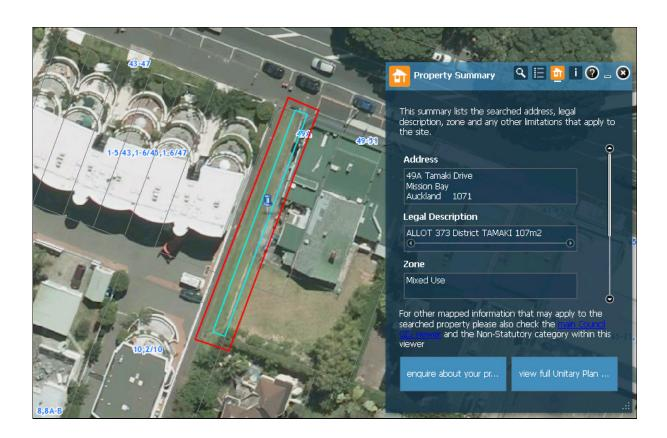






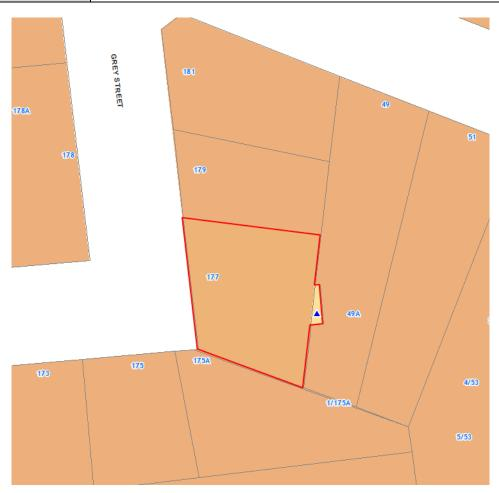
Rule or Section of Unitary Plan	MAPS - ZONE
Subject Site (if applicable)	49A Tamaki Drive, Mission Bay
Legal Description (if applicable)	ALLOT 373 District TAMAKI 107m2
Nature of change	This parcel is incorrectly zoned as 'Mixed Use'. Its correct zoning is 'Road'
Effect of change	
Changes required to be made	Change the zoning to 'Road'







Rule or Section of Unitary Plan	MAPS - ZONE
Subject Site (if applicable)	177 Grey Street Onehunga Auckland
Legal Description (if applicable)	LOT 2 DP 35200 LOT 1 DP 188186
Nature of change	This part of parcel has been zoned as 'Mixed Housing Suburban' by mistake.
Changes required to be made	Change zoning of this parcel from 'Mixed Housing Suburban' to 'Mixed Housing Urban'.



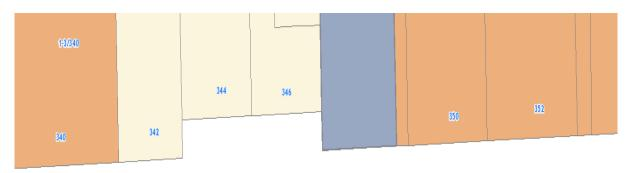


Rule or Section of Unitary Plan	MAPS - ZONE
Subject Site (if applicable)	Near 62 Hill Street Onehunga
Legal Description (if applicable)	Pt Lot 9 DEEDS O 17
Nature of change	This part of parcel has been zoned as 'Mixed Housing Suburban' by mistake.
Effect of change	
Changes required to be made	Change zoning of this parcel from 'Mixed Housing Suburban' to 'Single House'.

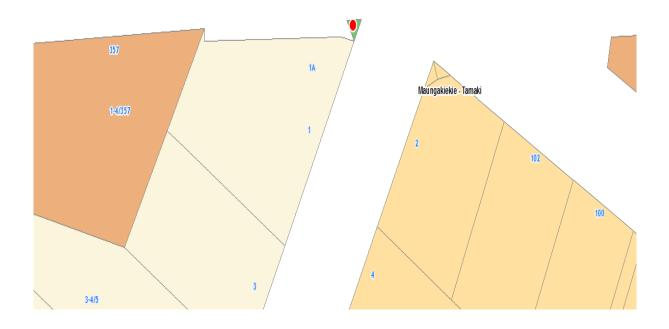




Rule or Section of Unitary Plan	MAPS - ZONE
Subject Site (if applicable)	Near 1A Ferndale Road
Legal Description (if applicable)	Near Flat 2 DP 200380 on Pt Lot 1 DP 32359 1/2 SH 1003m2
Nature of change	This part of parcel has been zoned as 'Public Open Space-Conservation'.
Changes required to be made	Zone should be changed to 'road.

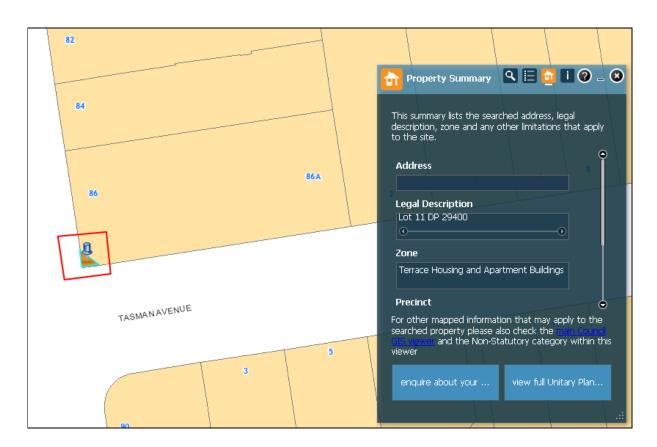


ELLERS LIE-PANMURE HIGHWAY





Rule or Section of Unitary Plan	MAPS - ZONE
Subject Site (if applicable)	86A Carrington Road, Mount Albert
Legal Description (if applicable)	Lot 11 DP 29400
Nature of change	The small corner parcel needs to be rezoned as 'Mixed Housing Suburban' to match the rest of the property. It is currently zoned as 'Terrace Housing and Apartment Buildings'
Effect of change	
Changes required to be made	Change zoning of the small corner parcel to 'Mixed Housing Suburban'





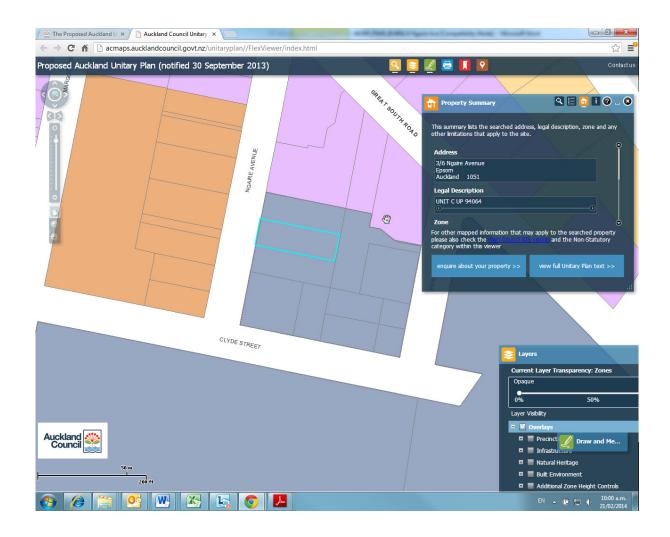
Memo Date 10/10/2013

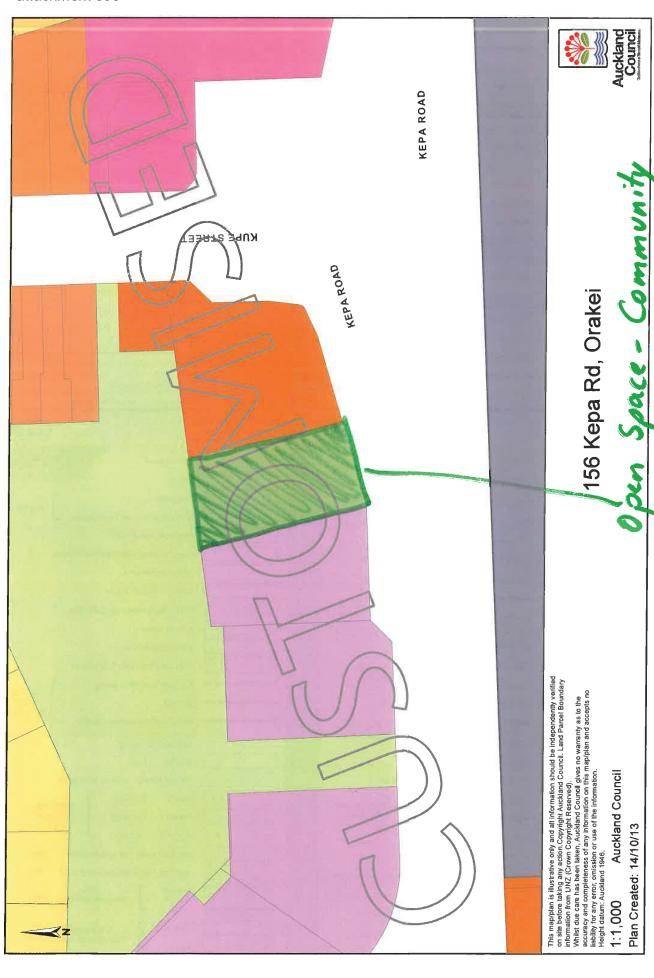
To: Unitary Plan Manager

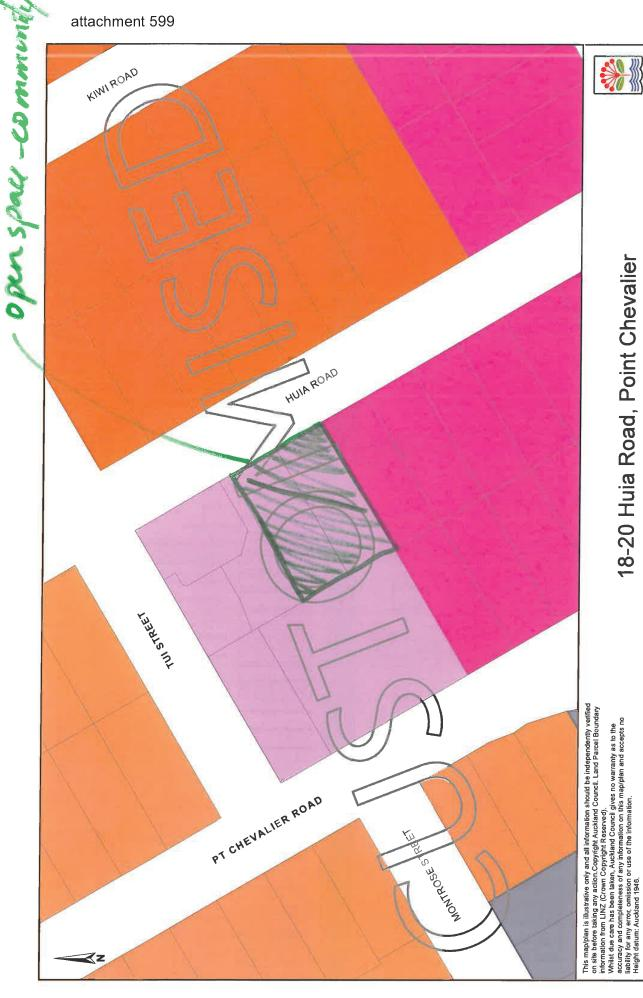
From: Tony Reidy

Subject: Plan Modification M00

	7
Rule or Section of Unitary Plan	Zoning of 1/6 & 2/6 Ngarie Ave, Epsom
Subject Site (if applicable)	1/6 & 2/6 Ngarie Ave, Epsom
Legal Description (if applicable)	Lot 1 DP 93260
Nature of change	Residential properties incorrectly shown as Special Purpose: School zone. Properties are adjacent to Diocesan School for Girls (who also own 3/6 Ngarie Ave) which is correctly zoned as Special Purpose: School zone.
Effect of change	Applies the correct zoning – Mixed Housing Urban, to privately owned residential properties. Property owners are: 1/6 WJ Eaton 2/6 YF Wu & CG Houghton 3/6 Diocesan School for Girls A clause 16 amendment is deemed appropriate for the following reasons: • 1/6 & 2/6 are clearly not part of Diocesan School for Girls and is not used for education purposes; • This change therefore corrects an error; • A Special Purpose: School zoning of the residential properties (1/6 & 2/6) is unduly restrictive (as residential development is not a permitted activity); • No partly will be disadvantaged with the change in zoning from Special Purpose: School zone to Mixed Housing Urban; • The Mixed Housing Urban zoning is consistent with the zoning of properties in the vicinity (to the west). (Note: the site was zoned Mixed Housing in the March 2013 draft Unitary Plan)
Changes required to be made	Rezone area shown on the attached map as Mixed Housing – Urban.





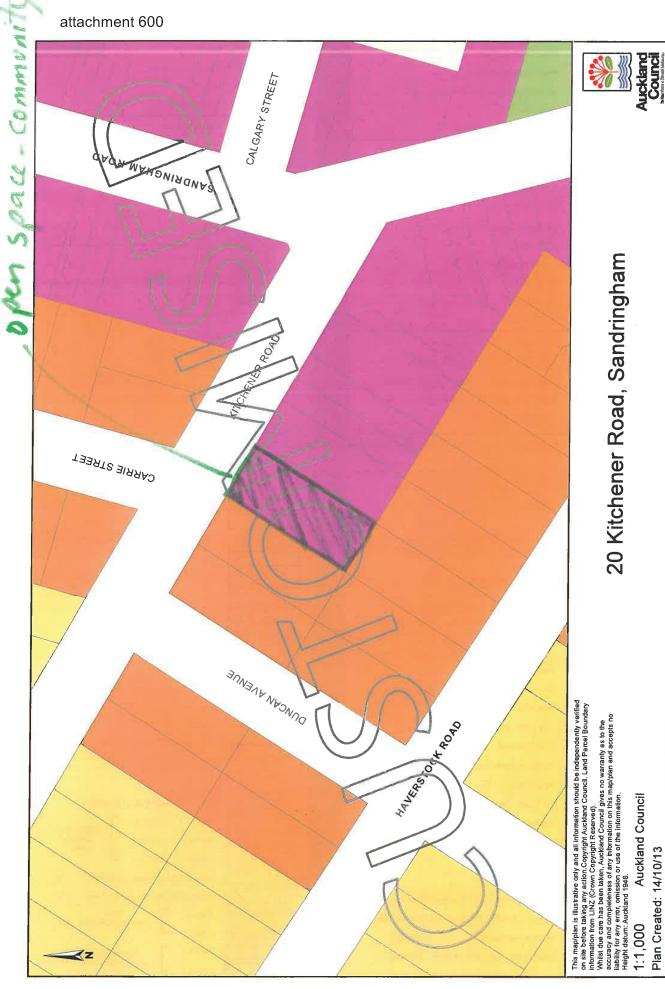


18-20 Huia Road, Point Chevalier

Auckland Council

Auckland Council 1:1,000

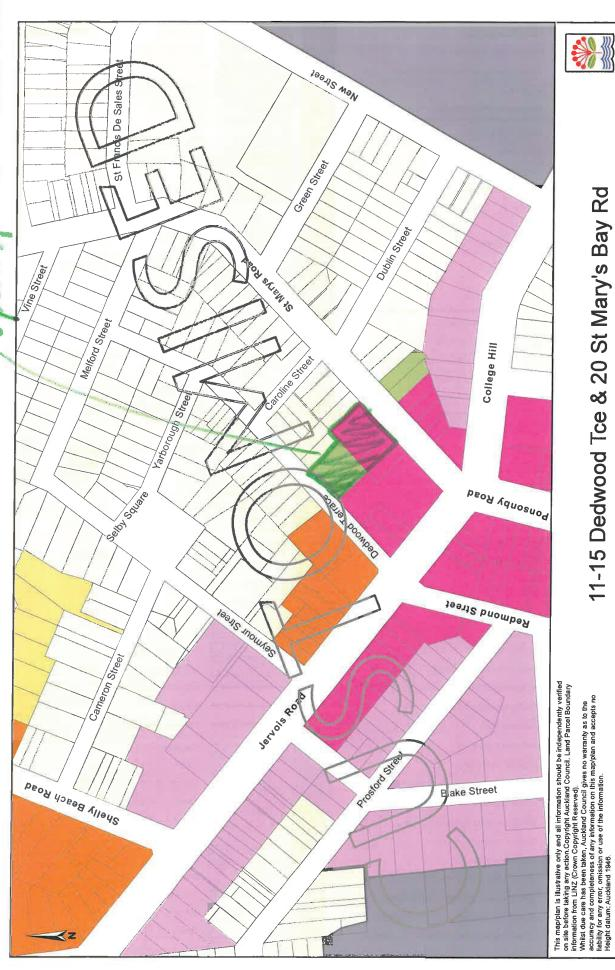
Plan Created: 14/10/13



20 Kitchener Road, Sandringham

Auckland Council 1:1,000

Plan Created: 14/10/13



11-15 Dedwood Tce & 20 St Mary's Bay Rd

Auckland Council

Plan Created: 15/10/13